



BUILDING CONSENSUS THROUGH COMMUNITY ENGAGEMENT

To date there have been **over 37 meetings** with local officials, community and business leaders to develop a consensus-building process that is:

Inclusive • Participatory • Collaborative • Cooperative • Transparent • Agreement-Seeking

About The SW 10th Street Consensus Building Initiative:

WHAT: To identify concerns on current and future conditions along the SW 10th Street corridor between Florida's Turnpike and I-95 and develop consensus on potential near and long-term transportation improvements.

WHO: The Broward Metropolitan Planning Organization Board, which is mandated by Federal and State law to set priorities for funding transportation initiatives, and in whose 2040 Long Range Transportation Plan transportation funding priorities must be identified.

WHY: To seek consensus through public engagement that identifies transportation alternatives to address compounding transportation congestion and noise while considering the livability issues that are important to residents living in communities along the corridor.

WHEN: Community meetings and meetings with local officials began in early 2015. The Community Oversight Advisory Team has been meeting since Fall 2015 and there are more meetings to come.

WHERE: Get engaged - Visit <u>www.SW10thStreetVision.org</u> for a list of remaining meetings and other opportunities for input or send questions or input by email to <u>info@SW10thStreetVision.org</u> or call (954) 822-7955.

COMMUNITY OVERSIGHT ADVISORY TEAM (COAT)

A group of individuals who represent stakeholder groups from engaged communities within the project study area:

WHO IS REPRESENTED ON THE COAT?	
Deerfield Beach - 9 members	Other Cities - 8 Members
4 Residents from along the corridor	2 from Coral Springs
2 Business Representatives	2 Coconut Creek Representatives
3 Citywide Representatives	2 Parkland Representatives
	2 Area-wide Representatives

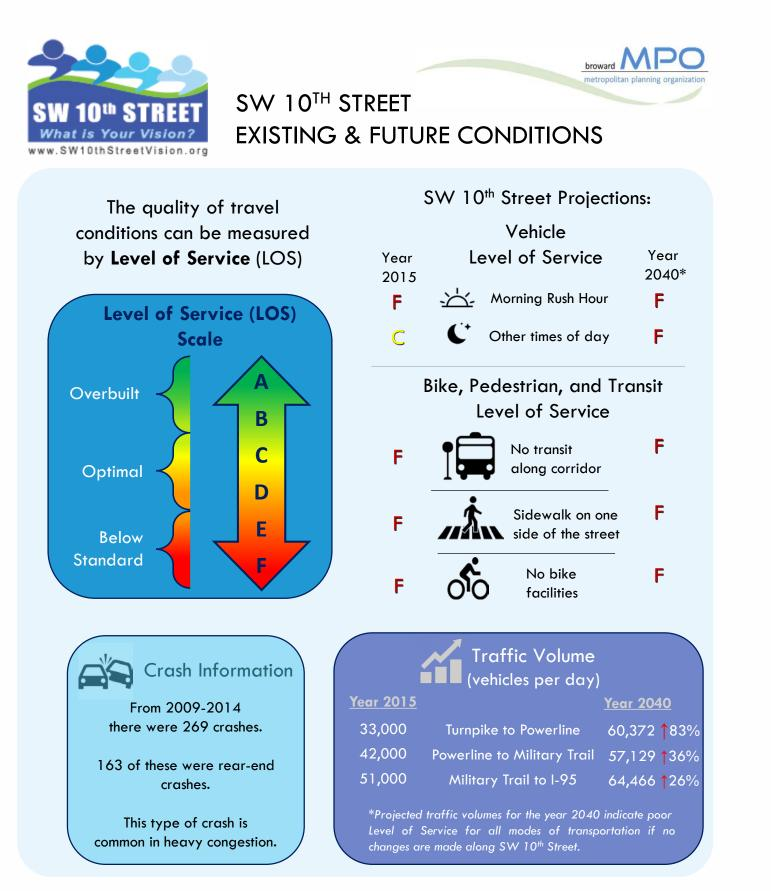




SW 10th STREET TODAY

SW 10th Street is a major regional connector that provides access to businesses and residential communities. The corridor connects several major cities in Broward county and provides access to I-95 and Florida's Turnpike.





Learn more about SW 10th Street:

View the current traffic

For more information, call the SW 10th Street Team at 954-822-7955 or email <u>info@SW10thStreetVision.org</u>.

conditions

- Take a fact sheet
- View the aerials showing major landmarks, intersection locations and other information about what's along the corridor





STATION 3a


TOOLS FOR TRANSPORTATION IMPROVEMENTS

What do you Like and Dislike?

Noise

Berms and Vegetation

Noise walls





Economic Development

Non-motorized facilities such as sidewalks and bike lanes

Attractive roadside features





Greenspace, sidewalks, and parking







TOOLS FOR TRANSPORTATION IMPROVEMENTS What do you Like and Dislike?

Infrastructure

Depressed Roadway









Crosswalks

Turbo Lanes




Complete Tunnel from Sawgrass to I-95



Traffic/Congestion Management

Park-n-Ride Lot





Synchronized Traffic Signals



Express Bus







SW 10TH STREET DRAFT VISION

SW 10th Street provides access to major highways as well as to people's homes and businesses. While there is not yet a design identified for SW 10th Street, it is important to outline a Vision for the corridor based on what is important to the Community.

Through collaboration and evaluation of the community needs and concerns, we have heard that improvements along SW 10th Street should:

- Minimize visual obstructions
- Enhance Community Connectivity
- Minimize traffic noise
- Minimize noise and impacts during construction
- Promote economic development and access to businesses
- Preserve local access
- Provide community greenspace
- Minimize negative impacts to the environment
- Reduce demand for travel along SW 10th Street by encouraging tolling, carpooling and transit





DRAFT DISCUSSION POINTS FOR FUTURE RECOMMENDATIONS

The final outcome of the SW 10th Street Visioning process will be a recommendation to the Broward Metropolitan Planning Organization Board on what type of improvements on SW 10th Street the community would support. This recommendation will give the MPO and the Florida Department of Transportation direction if the project moves into the next stage, which would be a Project Development & Environmental (PD&E) study.

As a result of the COAT process, some draft ideas have already been generated:

... Utilize attractive noise walls consistent with

community character and/or well-landscaped

berms in the communities along SW 10th Street

that desire them.

...To the greatest extent possible, utilize attractive roadside features and greenspace to encourage bicycle and pedestrian activity.

...Consider options that provide bicycle, pedestrian, and transit

facilities for users of SW 10th Street.

...Where possible, utilize a depressed

roadway along SW 10th Street to

enhance regional connectivity while

preserving and enhancing community

character and livability.





GETTING INTO THE DETAILS

Detailed Questions About SW 10th Street...

During the Consensus Building process with the Community Oversight Advisory Team, several questions were asked about what kind of impacts a project along SW 10th Street may have. Since this is still the Planning phase, some data has been collected, but there is much more detailed analysis that is required. This would occur in a Project Development & Environmental (PD&E) Study, which might address the following:

- What are the unintended consequences?
- How will the design of SW 10th
 Street change at each of the major intersections?
- What will signalization improvements do to relieve traffic along SW 10th Street?
- With improvements between 1-95

- Where will traffic be routed during construction?
- What will the air and noise quality be during and after construction?
- What will be the price of mitigating the negative impacts?
- What will happen at Military Trail and Powerline Rd?
- How will improvements at the

and the Turnpike, what will happen when the traffic gets to those interchanges?

• What will be the construction impacts?

interchanges impact traffic on SW 10th Street?





GETTING INTO THE DETAILS

A Project Development & Environmental (PD&E) Study can answer detailed questions. What happens in a PD&E study?

Public Involvement

This includes public meetings, small group meetings within the community, involving elected and appointed officials, identifying leaders and stakeholders and conducting extensive community outreach. Public Involvement is an ongoing effort that continues throughout the duration of the study, with at least 3 required public meetings. There can be more if needed.

Data Collection

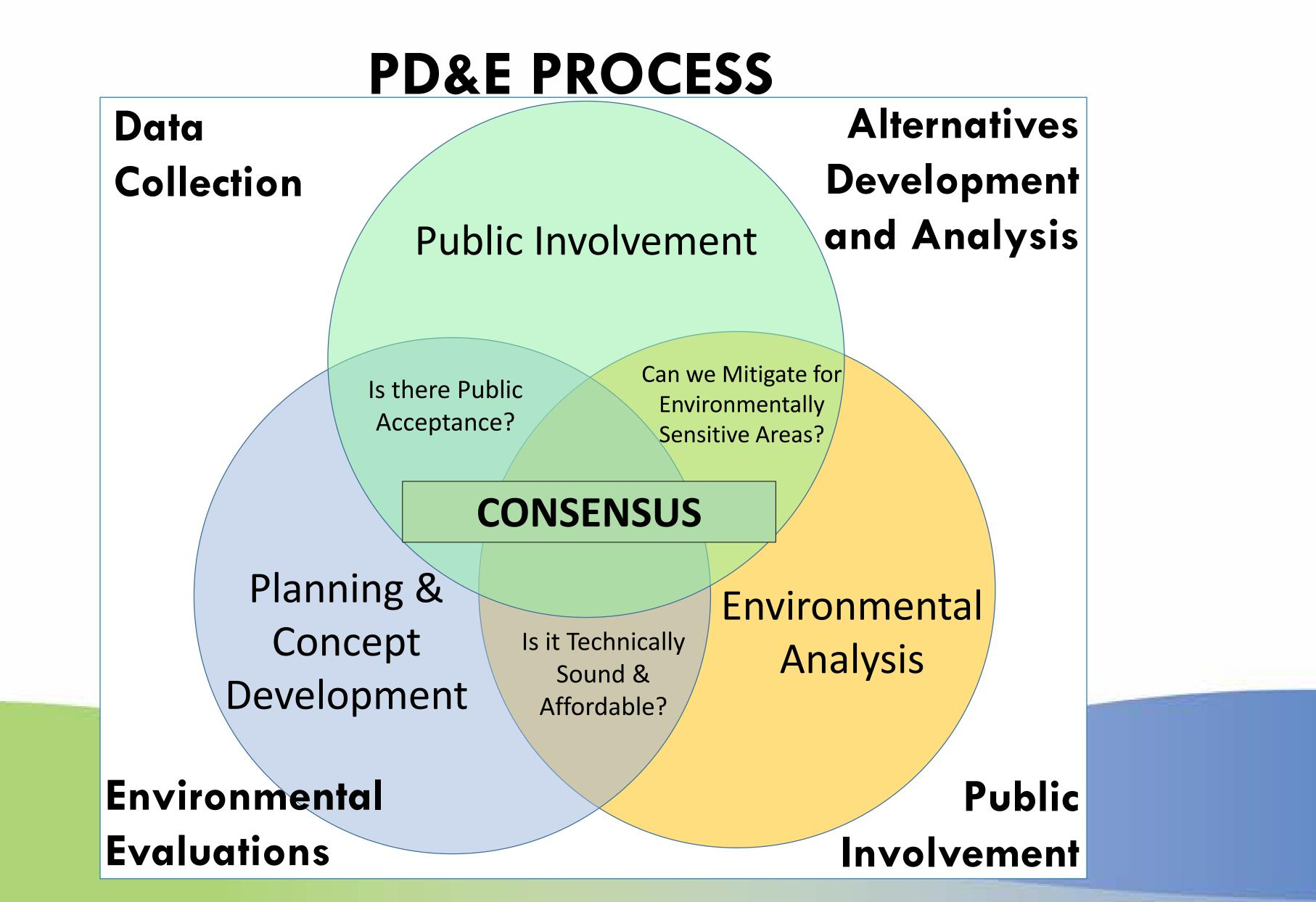
Collection of all available data along the road including existing roadway features, traffic counts, land use, drainage information, locations of environmentally sensitive areas, threatened or endangered species, existing traffic noise levels and air quality conditions.

Alternatives Development and Analysis

This involves developing solutions that meet the project objective in a way that doesn't hurt the environment, is acceptable to the public, is affordable and is consistent with public and agency input.

Environmental Evaluations

Before and during concept development, environmental reviews identify potential impacts to the natural environment including wildlife habitat, public lands and wetlands. This information helps in the development of solutions that can avoid or minimize environmental impacts.










PLEASE GIVE US YOUR FEEDBACK

Tell the Broward Metropolitan Planning Organization and the Florida Department of Transportation your thoughts! Please take a moment to provide us with your comments.

Fill out a comment card and leave it in the comment box, call us, send an email, or drop something in the mail. Public input is the key to success!











Email: info@SW10thStreetVision.org

Call: 954-822-7955

Mail to:

- Post Office Box 1697
- Fort Lauderdale, FL 33302

www.SW10thStreetVision.org/GetEngaged