Prioritizing Space for Bikes in Urban Centers:

Planning, Implementation, and Evaluation

José R. Gonzalez, P.E. City of Miami Beach, Director, Transportation and Mobility Department Alia Awwad, PE. Principal/Florida Lead, Alta Planning + Design, Inc.



Reevaluating The Existing Transportation Needs of The Community

By Prioritizing People Who Walk, Bike, or Take Transit

2016 Miami Beach Transportation Master Plan (TMP)

Goal 1: Prioritize people

Goal 2: Provide reliable, convenient, and consistent transit

Goal 3: Develop a safe, connected, and consistent bicycle network

Goal 4: Provide accessible and convenient off-street parking

Goal 5: Ensure planned developments are in concurrence with multimodal capacity

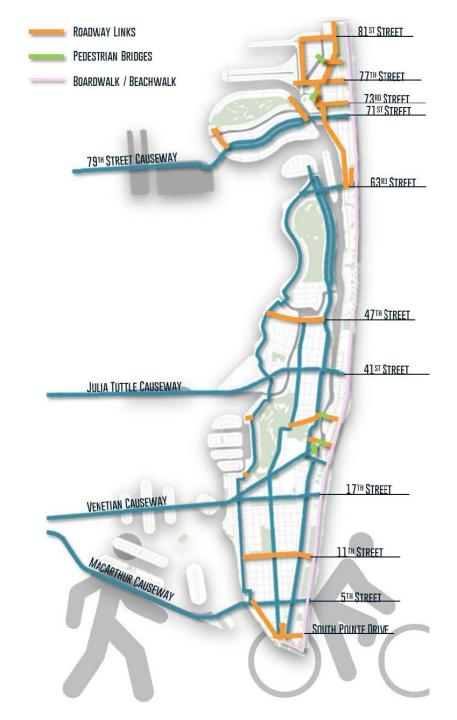
Goal 6: Plan for efficient freight mobility and delivery of goods





Bicycle Pedestrian Master Plan (BPMP)

The BPMP, which includes a Street Design Guide, is a tool for future guidance toward the implementation of a true citywide multi-modal network.



The Bike Network Vision

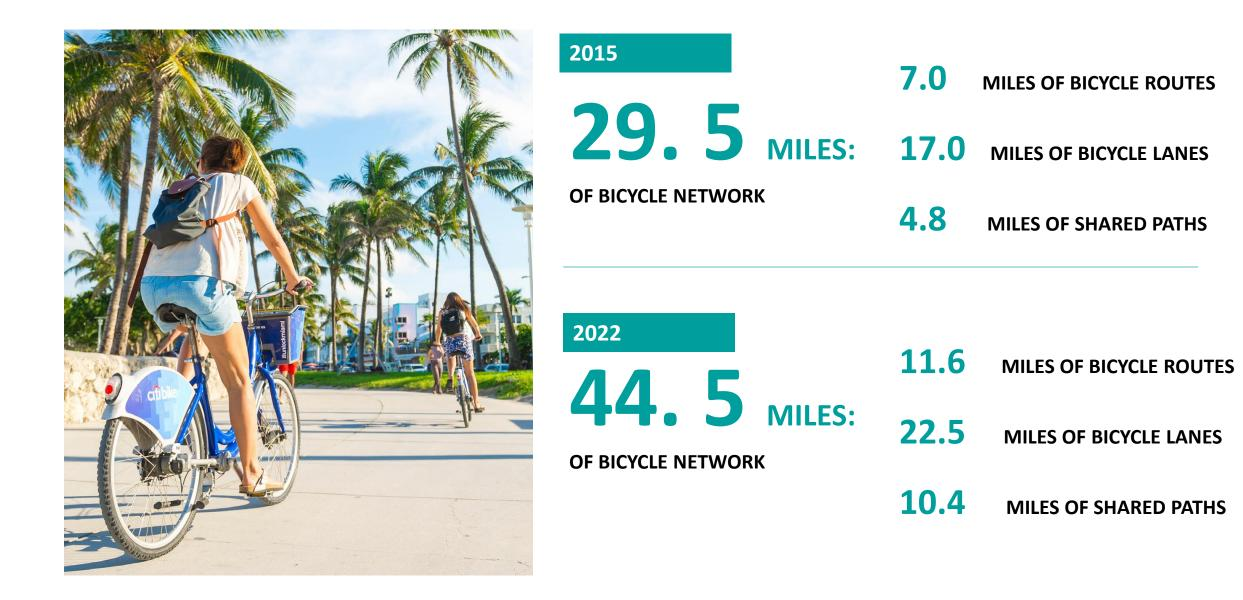


\$20 million over 20 years

- *Category 1:* Filling in the Gaps
- *Category 2:* Improvements to Existing Facilities
- Category 3: Aspirational



Today, Miami Beach has a vast network of bikeways! **alta**



City's First Protected Bikeway: Meridian Avenue



The Impetus

"The most desirable place I would ride my bike would be Meridian because of the shade but that just isn't possible with the amount of traffic."

Chad Blaize, Resident



Creating a Connected Bike Network



Bicycle Pedestrian Master Plan

Category 1: Filling in the Gaps

7 Protected bike lanes along Meridian Ave, between Dade Boulevard and 16 Street.

alta

Challenges

- Limited Right-of-Way
- Limited pedestrian crossings
- High crash corridor
- Vehicular level of service
- Existing on-street parking





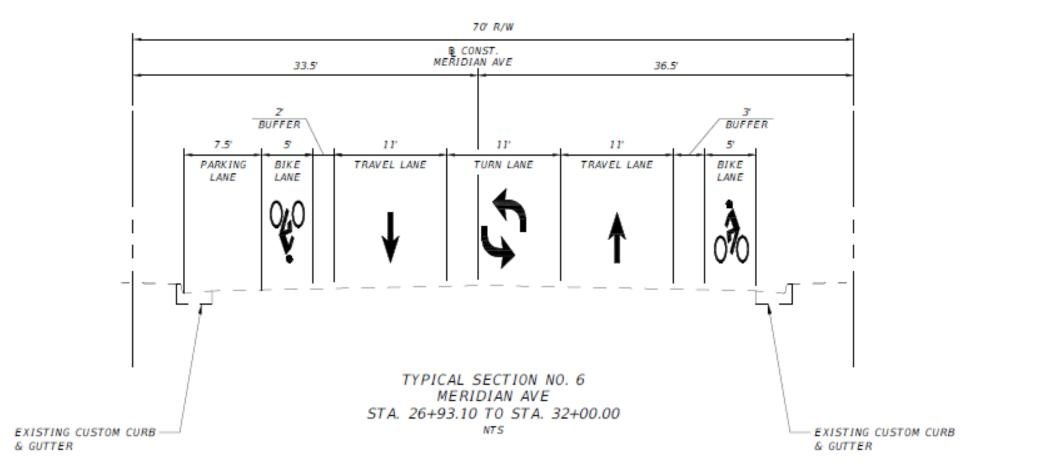
Meridian Avenue

Between 16th Street and Dade Boulevard

Right-of-Way	56' (back of sidewalk)
Pavement Width	46'
Posted Speed Limit	25 mph
Daily Volume	9,600-12,000 ADT
Number of Lanes	4
FDOT Context Classification	C6 Urban Core
Road Jurisdiction	City
Functional Classification	Collector
Vehicular LOS	LOS D
Transit routes	2
Development Pattern	Compact Urban, Residential

Proposed Design





Planning, Design, and Construction

PUBLIC MEETING

17 Street Bicycle & Transit Feasibility Study and Meridian Avenue Bicycle Lane and Pedestrian Improvement Design



MIAMIBEACH

alta

Please join the City of Miami Beach to learn more about these exciting projects.

Thursday, March 28, 2019 6PM - 8PM 1700 Convention Center Drive Miami Beach City Hall 1st Floor Meeting Room

For more information, contact Levi Stewart Figueroa at LeviStewart@miamibeachfl.gov or 305.673.7514

17 Street Bicycle and Transit Feasibility Study

This study, in partnership with the Miami-Dade Transportation Planning Organization, is evaluating bicycle and transit improvements to the 17 Street corridor from West Avenue to the Beach Walk.

Meridian Avenue Bicycle and Pedestrian Improvement Design

Design review of the proposed bicycle and pedestrian improvement project for Meridian Avenue.

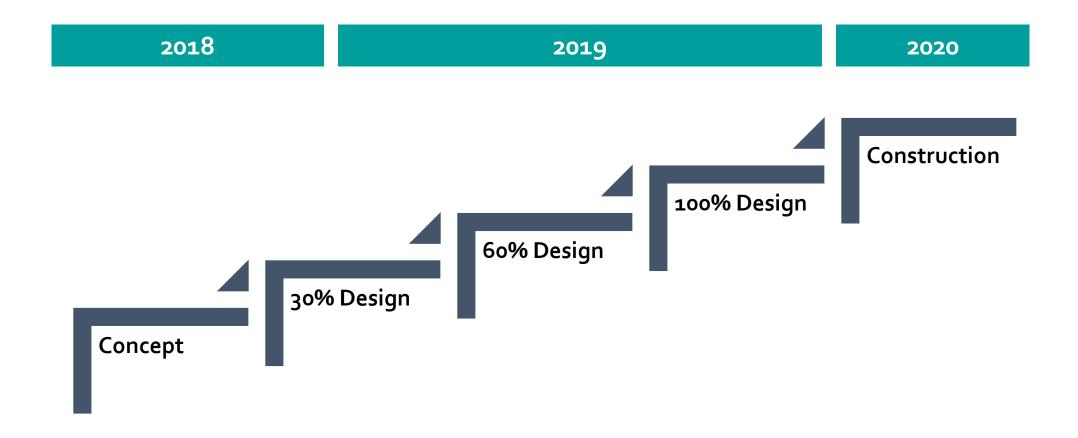


To request this material in alternate format, sign language interpreter (five-day notice required), information on access for persons with disabilities, and/or any accommodation to review any document or participate in any city-sponsored praceedings, call 305.604.2489 and select 1 for English or 2 for Spanish, then option 6; TTY users may call via 711 (Florida Relay Service).

For more information, visit https://www.miamibeachfl.gov/city-hall/cip/



Design and Construction



Meridian Ave Today

- ✓ City of Miami-Beach's ^{1st} Protected Bike Lane
- ✓ Miami-Dade County's 1st Lane Repurposing Project






alta

Lessons Learned

On-Street Parking

- Communicate needs early
- Quantify tradeoffs
- Compromise

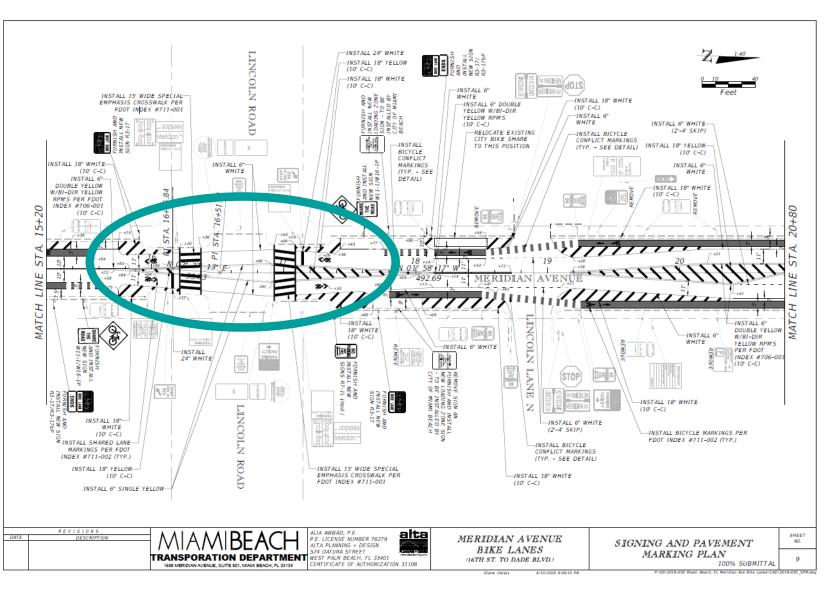




Design Flexibility

Design for Context






alta

Design Flexibility

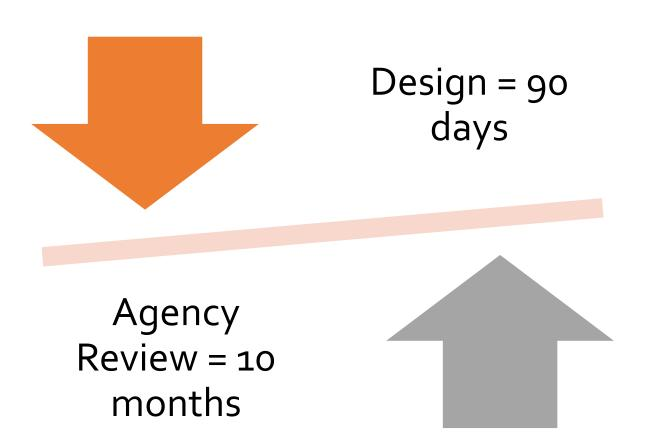
□ How Innovative Should You get?





Agency Review









Meridian Ave at Lincoln Lane N Crossing

Meridian Ave at 18th St-19th St Crossing

Meridian Ave Shared Use Path (Dade Blvd to 28th St)

Meridian Ave Neighborhood Greenway (1st St to 16th St) Thank you!