Better Streets | Better Communities | Better Broward

# Walking Audit Report

#### Appendix C

Walking Audit Presentation










**City of North Lauderdale and Margate** 

Southgate Boulevard from SW 81st Avenue to SR 7/US 441

May 23, 2019

### **Agenda**

- Introduction
- Brief presentation
- Walking audit
- Group discussion





WHEN WHERE Date: Thursday, May 23, 2019 Time: 5:00 p.m. - 7:00 p.m.

Meeting Location: Galaxy Skateway 7500 Southgate Boulevard,

North Lauderdale, FL 33068

DETAILS



Walking distance will be approximately 1 mile with water and snacks provided. This is an outdoor event so please be sure to wear sunscreen and comfortable shoes.

RSVP

For more information about the walking audit, including a route map, please visit Browardmpo.org/walking-audit. Please contact Stephanie Garcia at garcias@browardmpo.org for more information















For complaints, questions or concerns about civil rights or nondiscrimination; or for special requests under the Americans with Disabilities Act, please contact: Erica Lychak, Communications Manager/Title VI Coordinator at (954) 876-0058 or lychake@browardmpo.org



#### Purpose

 Experiential hands-on exercise that evaluates the walking environment

 Identify pedestrian (and bicyclist) issues such as safety, access, connectivity, comfort, and convenience

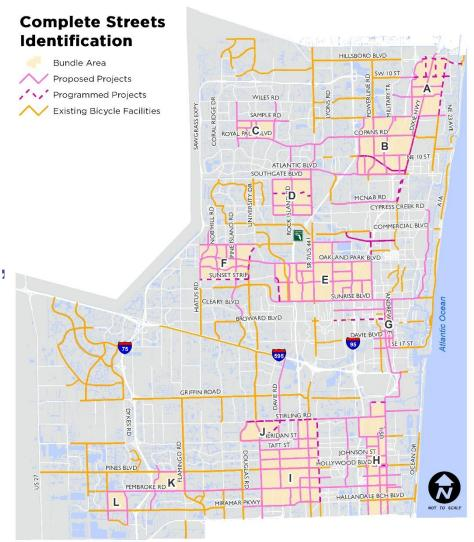
 Identify potential alternatives or solutions such as engineering treatments, policy changes, or education and enforcement measures





# **Complete Streets Master Plan**

- Intended to guide future investment in Complete Streets improvements by developing a prioritized list of projects based on technical, data-driven analysis including access to transit
- Help inform the scoping of key projects that will be incorporated into the Work Program





# Southgate Boulevard from SW 81<sup>st</sup> Avenue to SR 7/US 441

- Separated bicycle lanes (W of SW 65<sup>th</sup> Ave), bicycle lanes (E of SW 65<sup>th</sup> Ave), bike box (SR 7/US 441), continuous pedestrian zone (sidewalk gaps), and furnishing zone.
  - Length: ~2 miles
  - 2017 AADT: **21,100-30,500**
- 40 miles per hour W of SW 63<sup>rd</sup> Avenue
- 30 miles per hour E of SW 63<sup>rd</sup> Avenue
- 4-Lane Divided Roadway
- Sidewalk Gaps







































































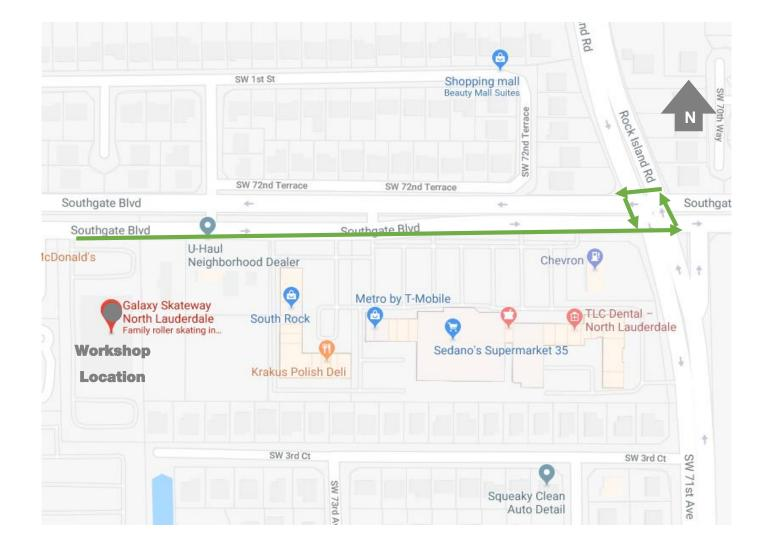


- Organize into 3 groups
- Group sizes can range from 5-10 people
- Group leaders will be responsible for leading the discussion and enter feedback and data
- Participants are encouraged to take notes and photos



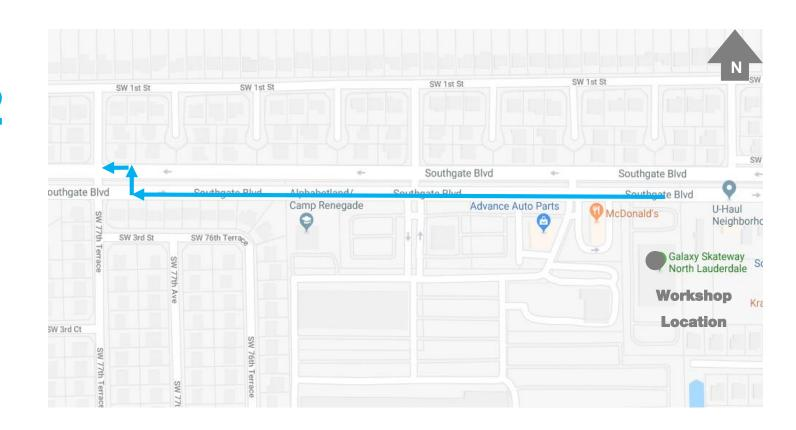


# Route 1





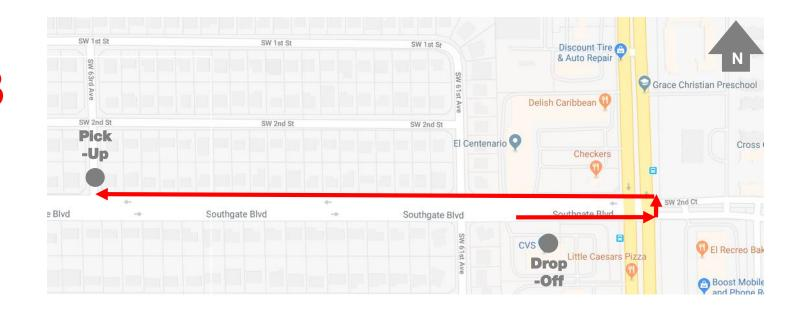
#### Route 2





#### Route 3







# **Group Discussion**

- Conclusion of the walking audit
- Aerial map of the corridor
- Quickly summarize and look at the data







#### **Contact Us**

**Stephanie Garcia** 

**Broward MPO** 

garcias@browardmpo.org

**Stewart Robertson** 

Kimley-Horn and Associates

stewart.robertson@kimley-horn.com